





Cautionary Statement

- This presentation contains forward looking information
- Forward looking information is based on management assumptions and analyses
- Actual experience may differ, and those differences may be material
- Forward looking information is subject to significant uncertainties and risks as they relate to events and/or circumstances in the future
- This presentation must be read in conjunction with other financial statements and the disclosures therein

PGS Business Structure



Marine Contract



Marine market leadership

28%* of 2016 revenues

Marine Contract delivers exclusive seismic surveys to oil and gas exploration and production companies

MultiClient



Diverse MultiClient library – Improving financial performance

62%* of 2016 revenues

MultiClient initiates and manages seismic surveys which PGS acquires, processes, markets and sells to multiple customers on a non-exclusive basis


Operations



Productivity leadership

Operations supports Marine Contract and MultiClient with vessel resources and manages fleet renewal strategies

Imaging & Engineering



Technology differentiation – Rapidly becoming at par with industry best

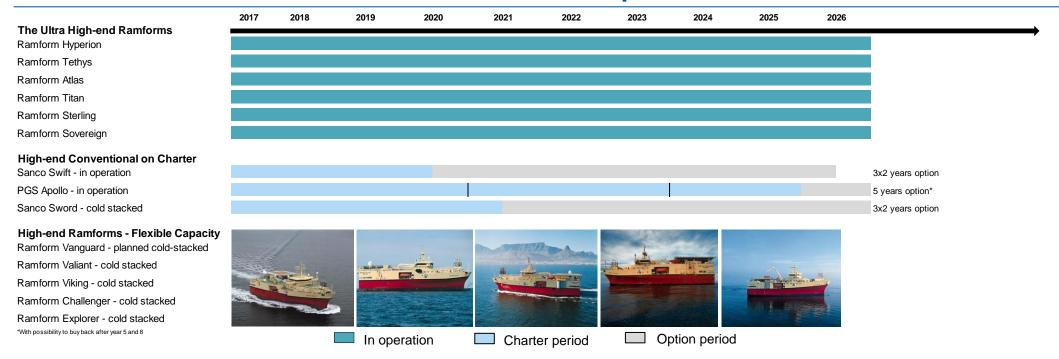
9%* of 2016 revenues

Imaging and Engineering processes seismic data acquired by PGS for its MultiClient library and for external clients on contract and manages research and development activities

*Remaining 1% relates to Other revenues.

PGS

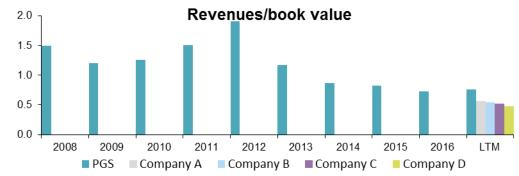
The World's Best Seismic Fleet with Flawless Operation

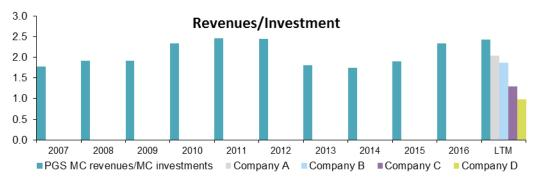


- Combination of chartered high capacity conventional 3D vessels and temporarily coldstacked first generation Ramform vessels:
 - Improves fleet flexibility
 - Chartered capacity with staggered expiry structure
 - Positions PGS well to take advantage of a market recovery

Industry Leading MultiClient Performance





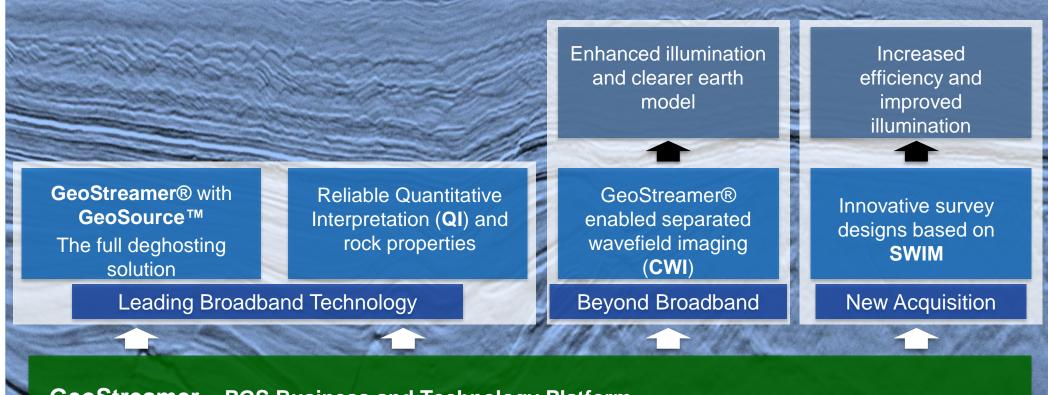




- Strategic priority since 2010 to increase weighting of the MultiClient business
 - Brings greater stability to overall Group performance in a highly cyclical market
 - MultiClient share of total market will continue to increase going forward
- Revenues currently dominated by MultiClient
 - 52% of revenues in 1H 2017, will increase significantly in 2H
 - Q2 2017 sales/investment of 2.9x
 - Most of EBITDA is generated by MultiClient activities
 - GeoStreamer, leading productivity and advanced, high quality imaging drives higher returns from library
- Retains flexibility to leverage a recovery in the marine contract market
 - Marine contract player with differentiating productivity and technology

GeoStreamer and Enhanced Imaging Capabilities



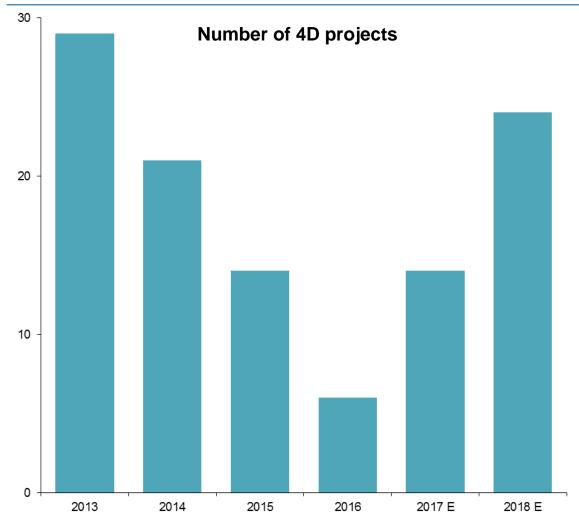


GeoStreamer – PGS Business and Technology Platform

- Enhanced resolution, better depth imaging and improved operational efficiency
- Enables the best sub-surface image for reservoir understanding and well placement

Premium 4D Offering and Strong Market Share



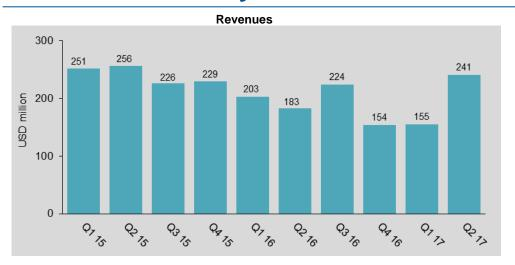


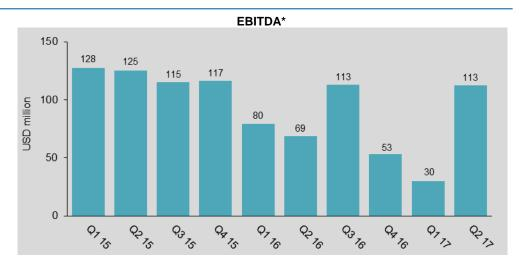
- Oil companies invest more in producing fields and fields under development
- Number of production seismic (4D) projects will more than double in 2017 compared to 2016, and is expected to increase further in 2018
- 4D activity increasing in North Sea, West Africa and Brazil
- PGS will conduct more than 50% of global 4D surveys for 2017
 - PGS is well positioned in the 4D market
 - ~35% of 2017 contract revenues expected to come from 4D

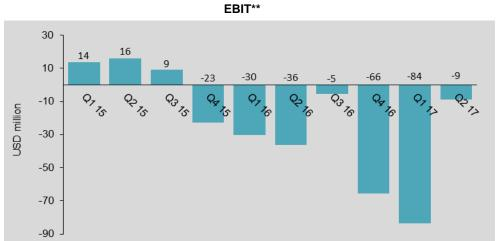
Source: PGS internal estimates.

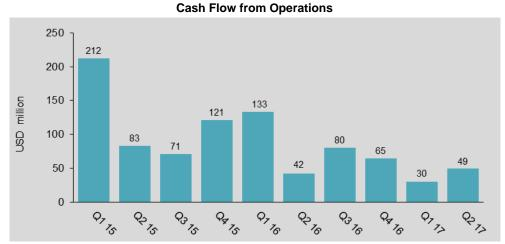


Financial Summary







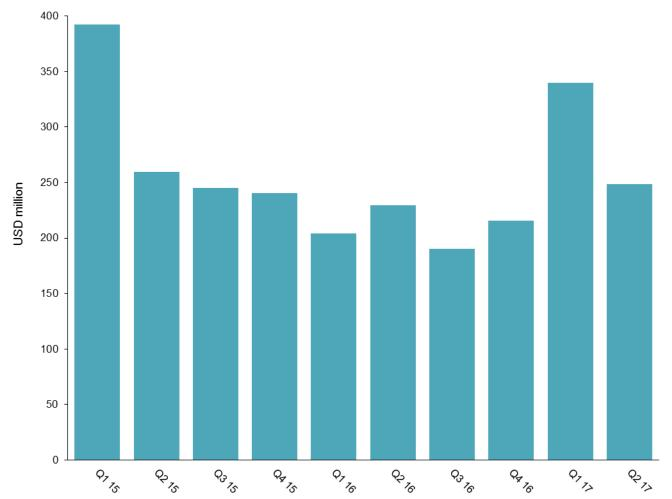


^{*}EBITDA, when used by the Company, means EBIT excluding Other charges, impairment and loss/gain on sale of long-term assets and depreciation and amortization.

^{**}Excluding impairments and Other charges.



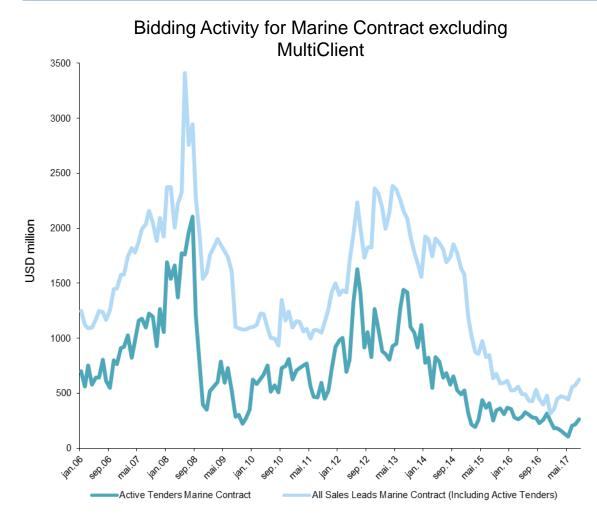
Order Book



- Order book of USD 248 million by end Q2 2017
- Vessel booking*
 - ~90% booked for Q3 2017
 - ~45% booked for Q4 2017
 - ~15% booked for Q1 2018
 - ~5% booked for Q2 2018

Market Activity





- Encouraging leads development for 2018
- Seismic demand primarily driven by:
 - Positioning for strategically important license rounds
 - Seismic commitments in E&P licenses
 - Significant increase in production seismic, especially in North Sea, West Africa and Brazil
- Overall relative MultiClient activity expected to continue to increase



Marine Seismic Market



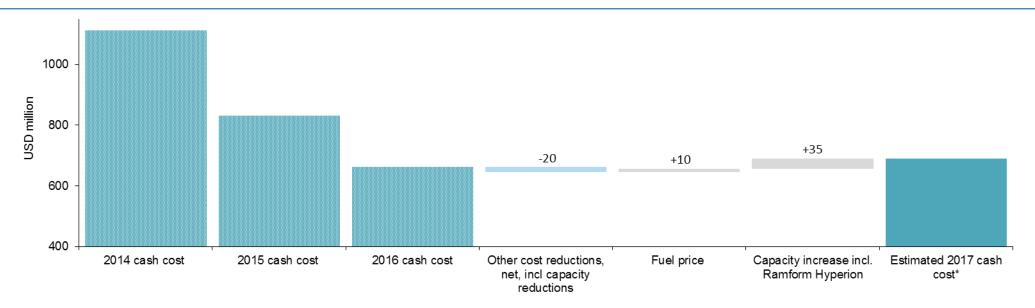
- Substantial improvement in oil companies' cash flow
 - Pockets of opportunity for Q2/Q3 contract pricing owing to more 4D production seismic and capacity constraints in some regional markets

Outlook

- Currently low and competitive contract bidding activity for Q4
- Improved bid pipeline for Q1/Q2 2018

PGS


Substantial Cost Reductions Achieved



- 2016 gross cash cost more than 40% lower than in 2014
- 2017 gross cash cost expected to be below USD 700 million modest increase from structurally lower level in 2016 mainly attributable to:
 - More operated capacity with full year operation of Ramform Tethys and delivery of Ramform Hyperion
 - Some increase of fuel prices
- Further USD 50-60 million of gross cash cost reductions announced in Q2 2017 with effect from Q4 2017
 - Cold-stack of Ramform Vanguard after North Sea season



Improving Competitive Position by Reducing Cost Base Further



- Substantial cost and CAPEX reductions delivered to address the weak market post 2013, but there is further potential
 - Several cost and CAPEX initiatives
 - Adjust capacity to market
 - Increase operational and seasonal flexibility
- PGS organizational structure established in 2010 to position the Company for growth
- A simpler and more effective organizational structure
 - Simplify and streamline organization to improve profitability and cash flow in a smaller and weaker market
 - Position the Company for MultiClient taking a larger share of vessel capacity
 - Adapt to a more centralized customer decision making process and less local content requirements
- Preserving PGS competitive advantages

Centralize – Simplify – Streamline

In Conclusion

Navigating in a Challenging Market Environment





- Q4 seasonally challenging for the industry
- Improved bid pipeline for Q1 2018
- Industry leading MultiClient performance
- Well positioned in a growing 4D market
- Initiating streamlining of organization and further cost and CAPEX reductions to improve profitability and cash flow





Balance Sheet Key Numbers



1,191.4 1,029.7

	June 30	June 30	December 31
USD million	2017	2016	2016
Total assets	2,860.1	2,970.3	2,817.0
MultiClient Library	606.7	686.1	647.7
Shareholders' equity	1,250.9	1,350.3	1,359.4
Cash and cash equivalents (unrestricted)	53.3	49.7	61.7
Restricted cash	111.5	95.0	101.0
Liquidity reserve	228.3	429.7	271.7
Gross interest bearing debt	1,290.1	1,352.3	1,191.4
Net interest bearing debt	1,126.2	1,207.6	1,029.7

- Liquidity reserve of USD 228.3 million
 - Drawings on the Revolving credit facility increased by USD 60 million in Q2 for working capital fluctuations, the Company expects to reduce drawing in Q3
- Total leverage ratio of 4.39:1 as of June 30, 2017, compared to 4.88:1 as of March 31, 2017
- Shareholders' equity at 44% of total assets

Consolidated Statements of Cash Flows Summary



	Q2	Q2
USD million	2017	2016
Cash provided by operating activities	49.4	42.4
Investment in MultiClient library	(43.8)	(41.8)
Capital expenditures	(17.1)	(67.0)
Other investing activities	(3.7)	(2.9)
Net cash flow before financing activities	(15.2)	(69.3)
Financing activities	29.7	2.4
Net increase (decr.) in cash and cash equiv.	14.5	(66.9)
Cash and cash equiv. at beginning of period	38.8	116.6
Cash and cash equiv. at end of period	53.3	49.7

First half	First half	
2017	2016	
79.4	175.8	
(77.4)	(90.1)	
(124.7)	(181.4)	
17.8	(100.2)	
(104.9)	(195.9)	
96.5	164.0	
(8.4)	(31.9)	
61.7	81.6	
53.3	49.7	

Full year
2016
320.9
(201.0)
(218.2)
(109.5)
(207.8)
187.9
(19.9)
81.6
61.7

- Cash flow from operating activities of USD 49.4 million in Q2 2017
 - Y-o-Y increase due to higher earnings, partially offset by a significant increase in accounts receivables as a result of high revenues in the second half of the quarter which will benefit cash flow in Q3 2017

Summary of Debt and Drawing Facilities



Long-term Credit Lines and Interest Bearing Debt	Nominal Amount as of June 30, 2017	Total Credit Line	Financial Covenants
USD 400.0 million Term Loan ("TLB"), Libor (minimum 0.75%) + 250 basis points, due 2021	USD 387.0 million		None, but incurrence test: total leverage ratio ≤ 3.00x*
Revolving credit facility ("RCF"), due 2020 Libor + margin of 325-625 bps (linked to TLR) + utilization fee	USD 225.0 million	USD 400.0** million	Maintenance covenant: total leverage ratio ≤ 5.50x, to Q2-2017, 5.25x Q3-17, 4.75x Q4-17, 4.25x Q1-18, thereafter reduced by 0.25x each quarter to 2.75x by Q3-19
Japanese ECF, 12 year with semi-annual instalments. 50% fixed/ 50% floating interest rate	USD 440.1 million		None, but incurrence test for loan 3&4: Total leverage ratio ≤ 3.00x* and Interest coverage ratio ≥ 2.0x*
December 2020 Senior Notes, coupon of 7.375%	USD 212.0 million		None, but incurrence test: Interest coverage ratio ≥ 2.0x*
December 2018 Senior Notes, coupon of 7.375%	USD 26.0 million		None

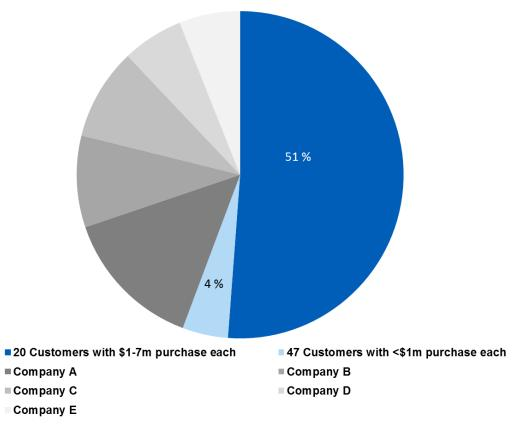
^{*}Carve out for drawings under ECF and RCF

^{**}Reducing to USD 350 million in September 2018.





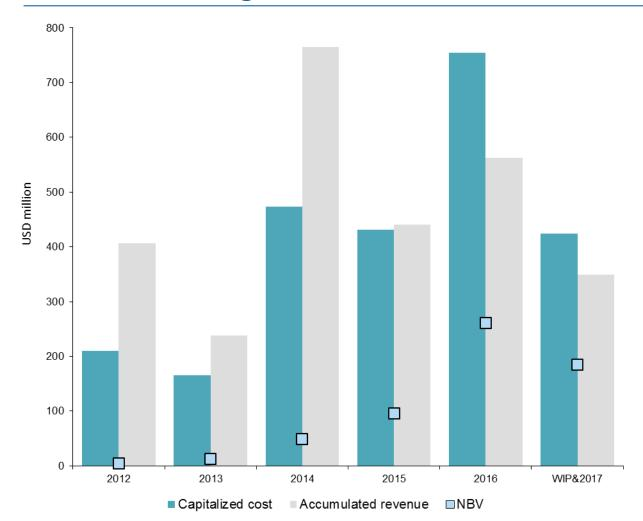
Customer distribution of Q2 MultiClient revenues



- PGS sold MultiClient data to more than 70 different clients world wide in Q2
 - Distributed over 90 projects
- PGS high quality GeoStreamer MultiClient data library attracts strong client interest, generating industry leading sales performance

MultiClient Vintage Distribution

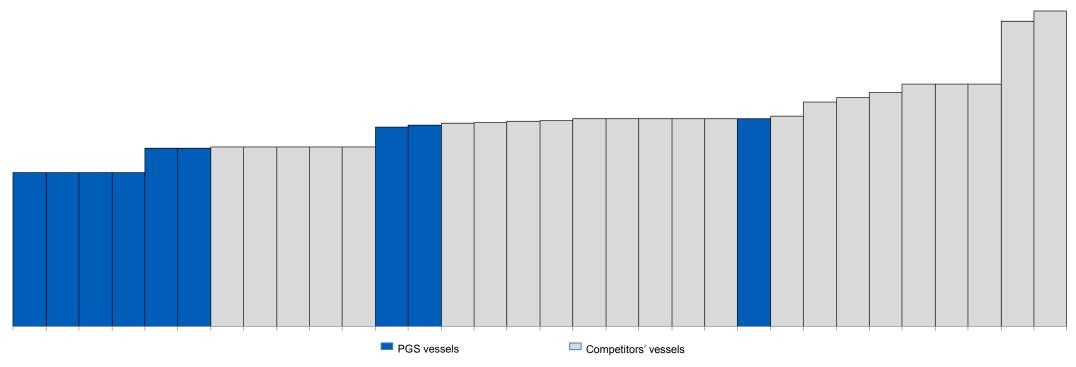




- MultiClient net book value of USD 606.7 million as of June 30, 2017
 - Down from USD 647.7 million at yearend 2016
- Moderate net book value for surveys completed 2012-2015
- Q2 2017 amortization rate of 61%
- 2017 amortization expense expected to be in the range of USD 350-375 million

PGS Fleet Best Positioned on the Industry Cost Curve





- PGS retains lead on lowest cash cost per streamer
- Ramform vessels best positioned for both large, and streamer intensive (4D) surveys

RAMFORM (25) **Titan-Class**



Setting the benchmark for this generation of seismic vessels and the next

Engineered for Geoscience



The Titan design ensures better performance and room for growth. The ultra-broad delta shaped hull provides fantastic seakeeping capabilities and also means a smooth ride.



Endurance

120 days without re-fueling.

Dry docking interval 7.5 years.

Maintenance at sea lowers operating costs.



Redundancy

3 propellers, each with 2 motors - fully operational with 2 propellers.

2 engine rooms, each with 3 generators fully operational with 1 engine room



Fuel Capacity

Providing flexibility and endurance.



Widening the weather window and extending the seasons in northern and southern hemispheres without compromising HSEQ.



Power

Additional power enables more in-sea and onboard equipment.



Wire Pull @ 4.5 kts

This measures towing force through the water and is a more realistic representation of towing capability than bollard pull (300 tons)

Space = Flexibility

Three times larger than modern conventional vessels, the Titans offer a highly efficient work environment with ample space for equipment. maintenance and accommodation.

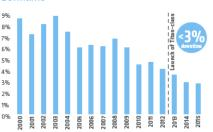


Towing & Handling

24 reel and streamer capacity and back deck automation provides flexibility. rapid deployment and safe retrieval.

Performance Results

Downtime



Ramform Titan - Zero maritime downtime and only 2.7% seismic downtime to date. Total sq.km acquired by Titan-class vessels is 89,712 sq. km.

Records



Rapid Deployment

16 streamers (each 8.1 km) safely deployed in just 73 hours.

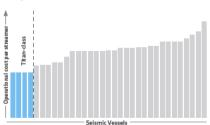
Large Spread

13.75 sq. km fan spread with 18 streamers (each 7.05 km) x 100 m separation (130 m at tail end).

Fast Acquisition

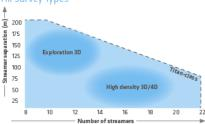
Highest production 175 sq.km in a day (average for this survey = 139 sq. km/day).

Cost/Streamer



Ultra high capacity seismic vessels are more cost effective.

All Survey Types



Titan-class vessels cover all the bases from highly efficient reconnaissance exploration surveys to the detailed resolution required for 4D production seismic

HSEQ

Layout supports One Culture operations improving all aspects of HSEQ.

Social zones, gym, stability -

rested crews perform better.



Stable platform minimizes risk of fatigue, trips and falls. Space to work, redundancy in power and propulsion. 2 stern-launched workboats. back-deck automation.

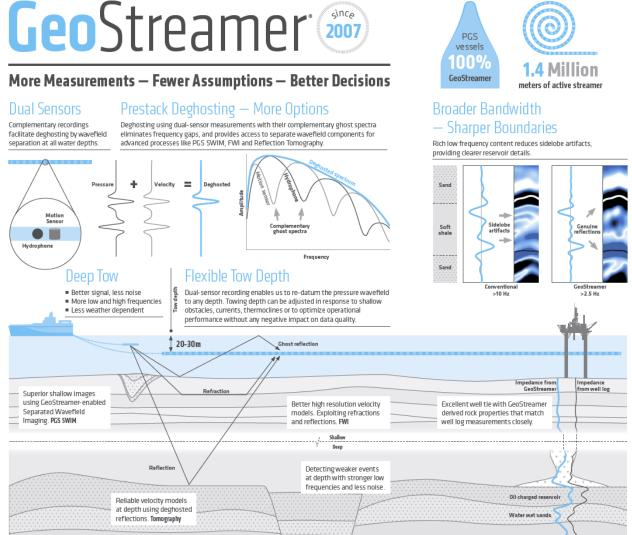


Larger spreads and faster turnaround mean fewer days on each job and leaves a smaller environmental footprint. DNV GL Clean Design - max SOx content of < 2.5%. Reactive catalysts reduce NO_x emissions by 90%

Future Proof




Superior platform to deploy the best dualsensor technology - 100% GeoStreamer, Equipped with streamer and source steering.



De-risking with Precise Rock Properties

GeoStreamer prestack deghosting provides reliable attributes for better understanding of rock and fluid distribution. Improved attribute computations reduce uncertainty and enable more precise estimation of reserves.





Monitoring Reservoir Changes

Wavefield reconstruction enables high repeatability for both legacy surveys and future 4D monitoring independent of sea-state. This reveals more subtle production-related changes.

Proven in all Play Types

SUB-SALT Improved signal recovery and amplitude characterization.

SUB-BASALT Clearer sub-basalt imaging and intrabasalt layer definition.

CLASTICS Reliable reservoir properties without the

need for well control.

CARBONATES Detailed mapping of internal structures and better porosity prediction.

| INJECTITES Resolution of complicated geometries and identification of true geological impedance boundaries.



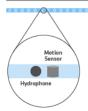


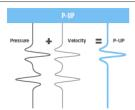
PGSSWIM

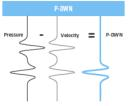
Extending Illumination and Angular Diversity

GeoStreamer data and SWIM imaging

Separated Wavefield Imaging (SWIM) is an innovative depth-imaging technology that uses both up- and down-going wavefields, recorded by GeoStreamer® dual hydrophone and motion sensors.








VIRTUAL SOURCES Utilizing sea-surface reflections and making each receiver a virtual source results in the survey area having increased source sampling and improved angular diversity and illumination.

SWIM + Survey Geometries





NARROW AZIMUTH TO WIDE TOW SWIM enables the design and use of cost effective acquisition geometries such as super-wide tow. For narrow azimuth surveys in shallow water SWIM yields better sampled data in the angle domain.

WIDE AZ IMUTH The extra subsurface illumination of sea-surface reflections combined with Wide Azimuth (WAZ) acquisition facilitates the imaging of salt flanks and other steeply dipping structures.





Reduce Acquisition Footprint

Turning the receiver spread into virtual sources vs and receiver arrays reduces source sampling in the crossline direction from the distance between sail lines to that between streamers. Using SWIM in shallow water fills in gaps in near-surface coverage successfully reducing the acquisition footprint (AF).

Further Uses



OCEAN BOTTOM DATA

SWIM has been successfully applied to seabed data such as ocean bottom node and cable recordings. SWIM can increase the shallow image area of the seabed and the underlying sediments by up to 700%.

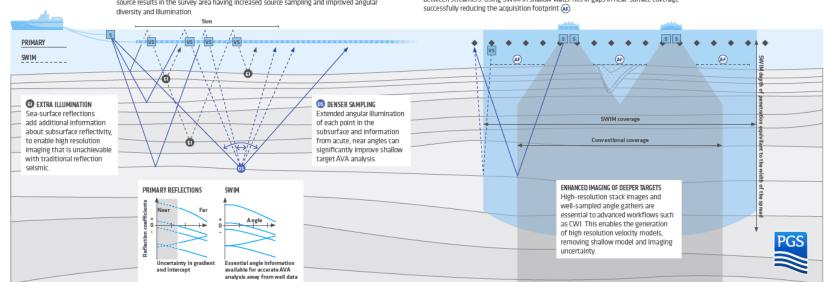


IMPROVED MULTIPLE REMOVAL

SWIM enables the generation of detailed shallow overburden images that are a requirement for some data-driven 3D SRME multiple removal methods.



REDUCING DRILLING RISK Superior illumination of the overburden using SWIM provides highresolution images suitable for shallow hazard work, helping to identify drilling risks



ACQUISITION **SOLUTIONS**

RAMFORM + GEOSTREAMER = EFFICIENCY + QUALITY

The unique combination of GeoStreamer® technology and Ramform® vessels delivers a premium imaging product to locate and derisk your prospect

Better Image Quality

Dual-sensors combined with towing the streamers deep, 3D spread control, source steering, continuous recording and the ability to tow dense streamer spreads, all contribute to subsurface images of greater clarity, accuracy and reliability.



Reduced Survey Time

Faster turnaround time means less exposure to weather and faster access to data. We minimize the time it takes to complete a survey using 3D spread control, source steering, continuous recording, flexible tow depth and barnacle mitigation.





Dual Sensors

- Wavefield separation
- · Better signal, less noise
- · Tow depth independent
- True broadband



3D SpreadControl

- Infill management
- Efficient deployment & recovery
- Improved 4D repeatability



Dense Spreads

- Better receiver sampling
- Increased 3D/4D resolution
- Improved 4D repeatability



Source Steering

- Infill management
- Efficient deployment & recovery
- Improved 4D repeatability



Flexible Tow Depth

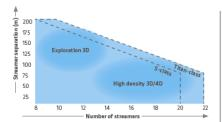
- · Less weather impact
- · Minimum drag, maximum efficiency
- Survey compatibility
- Increased 4D resolution

Continous Recording

- · Improved source sampling Increased vessel speed
- · Flexible record length

Survey Versatility

Our fleet is capable of covering all the bases from highly efficient exploration surveys to detailed 4D production seismic.



Define Challenge and Select Technology

Tailored acquisition geometries make it easier to solve imaging challenges. Subsurface complexity and geophysical objectives determine the acquisition and imaging solutions to produce the best quality images in the most effective way

Coverage Options

From single sail line to the ultimate full azimuth coverage. Target illumination increases with each additional pass and direction.



Single Vessel Survey:



Narrow Azimuth

(NAZ)

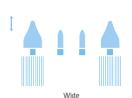






ΕM Azimuth and (MAZ) seismic

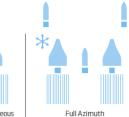
Multi Vessel Survey:



Azimuth

(WAZ/WATS)





(FAZ)

FAZ=WAZ+MAZ+SLO

Leading the Industry















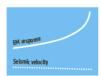






STREAMER


Reducing drilling risk



Hydrocarbon saturation

EM + seismic = reduced risk

Improved hydrocarbon saturation estimates



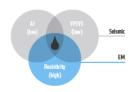
Resistivity

Hydrocarbon saturated rocks are typically highly resistive. Geologists access local resistivty data from well logs.



Sight & sound

Complementary data add new layers of comprehension: a bit like adding sight to sound. While seismic is the best measure of lithology, EM is more sensitive to changes in fluids.



Independent inversions

Seismic data can be inverted for velocity and for acoustic impedance. Inversion of EM data provides resistivity. Correlating all three improves drilling

hydrocarbon volumes.

Drilling success with EM

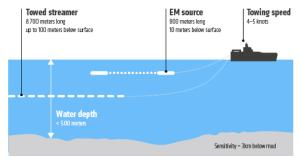
Barents Sea



Bønna dry

Operational 101

Towed streamer acquisition produces high density 2D or 3D EM data fast. The operation is very similar to seismic, making it easy to install, operate and even combine.






Fast

Flexible

Acquisition speed up to 200 sq. or line km EM data / day

Multipurpose EM can de-risk frontier prospects, reveal drilling hazards, or identify missed tail end production.

Adding EM to seismic



How and when

Improve ranking of prospects by adding 2D or 3D EM data to existing seismic data. Enhance EM resolution by using the seismic to guide the EM inversion

Acquire EM and 2D GeoStreamer data efficiently and simultaneously with the same vessel to plan new 3D seismic

HSEQ



Health

PGS' high standards apply.



Safety

Standard PGS towed streamer operations and equipment reduces risk

EM helps identify shallow gas drilling hazards.



Northern Europe is the region

with greatest EM coverage

so far. but feasibility studies

this technology has global

around the world show

notential

Environment

Low environmental impact.

Fewer vessel days = lower emissions in both standalone and simultaneous acquisition



Quality

Towed streamer EM produces high density data and permits onboard QC and processing.

